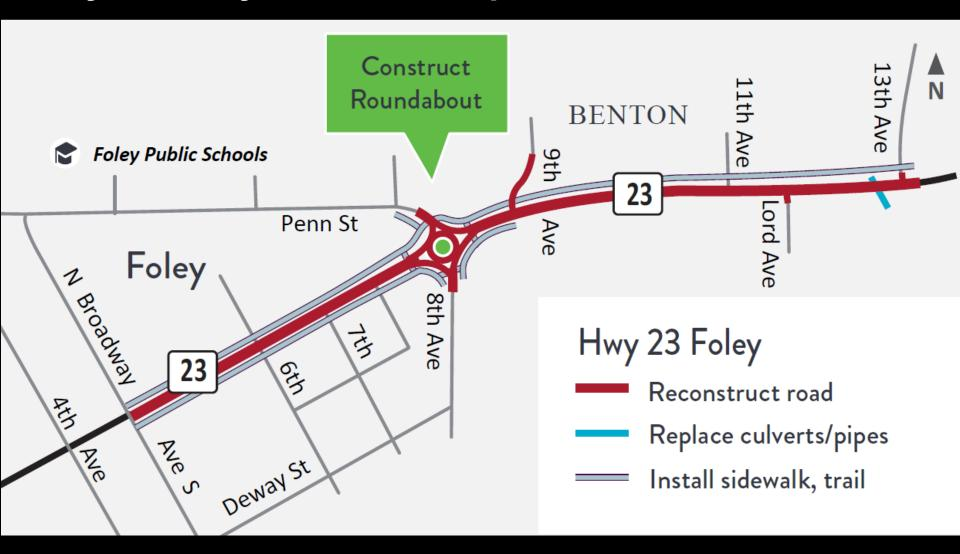
City of Foley Update

BENTON ECONOMIC PARTNERSHIP

JANUARY 26, 2023



Highway 23 Construction City of Foley Location Map



Safety Improvements

- Reconstruct one mile of Hwy 23 from Broadway Ave to east of 13th Ave.
- Construct roundabout at 8th Ave/Penn St.
- Realign 9th Ave east of roundabout.
- Install pedestrian trials/sidewalks.



Safety Improvements

 Install pedestrian crossings at roundabout and Broadway Ave.

 Add curb/gutter and street lighting urbanize the corridor.

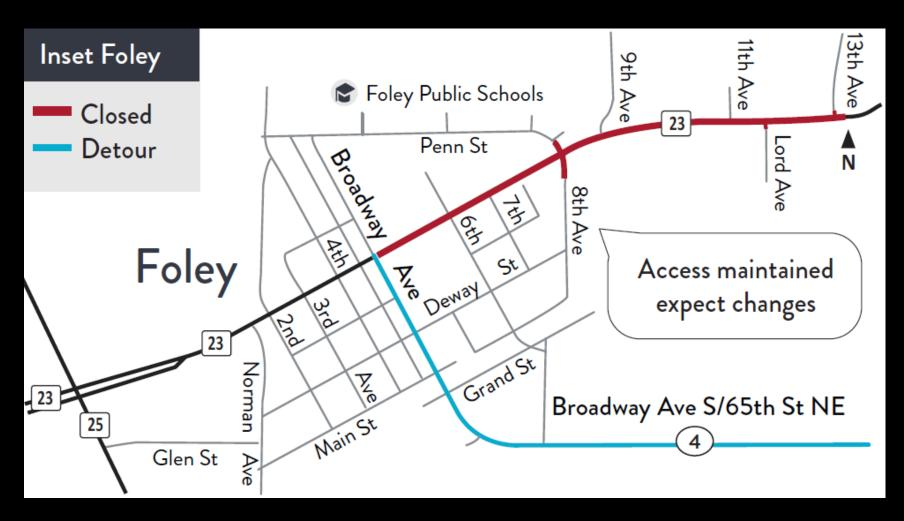





Other Improvements

- Water/Sewer/Storm Sewer relocations and improvements.
- Installation of fiber conduit along Highway
 23 for future broadband expansion.

Continuing this spring.... Detour starting May 2023:





Wastewater Regionalization Project



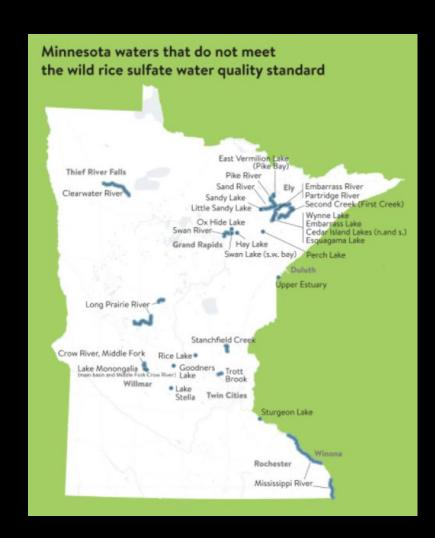


History of Project

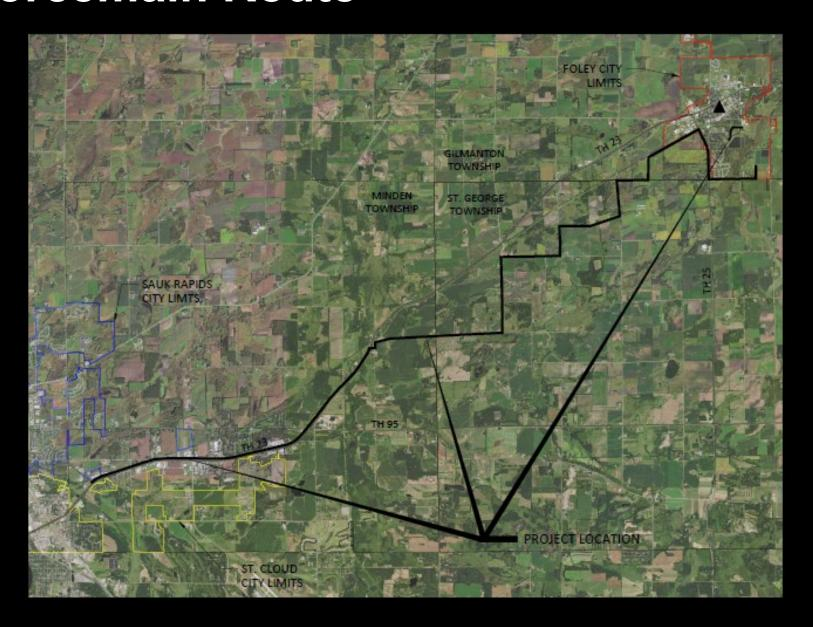
- 2017 Facility Plan Process Initiated
 - No new sewer extensions = no new building allowed!
- 2019 Facility Plan Approved
- 2019-2021 Funding Applications/Awards
 - \$8 million in state bonding.
 - \$7 million in state grant funds Still waiting on funds with state bonding bill!
- Construction Started Summer 2022 and continuing in 2023.
- Final hookup late summer/fall of 2023.

Why Regionalization?

- Long Term Treatment Option
 - Forcemain life expectancy is 60 years.
 - Equalization Pond builds in more flexibility.
- Partnership with other cities strength in numbers.
- Support existing industry and business.
 - Wet industry & meat markets
- Water Quality Standards
 - Sulfates
 - Phosphorus
 - Nitrates
 - PFAS: Forever Chemicals



Forcemain Route



























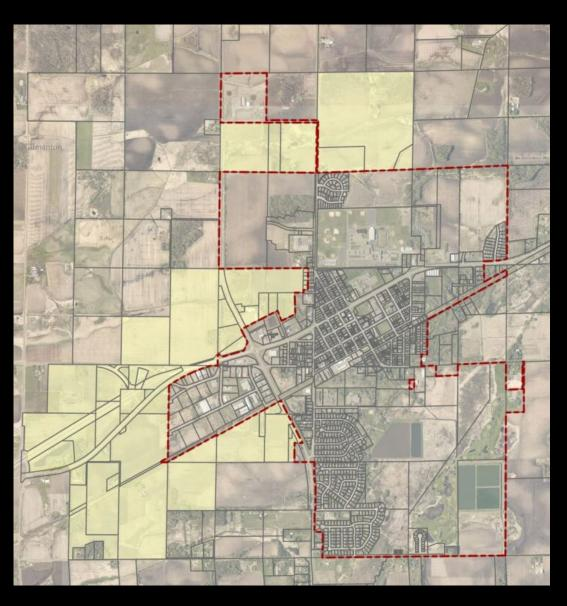


Project Details

- 15.8 miles of total forcemain (12 inches in diameter)
 - 8-20 feet deep
- 42 Air & Vacuum Release Manholes
- Wastewater Travel Time from Foley to St.
 Cloud 20 hours
- Pipe volume when full = 489,850 gallons
- Elevation difference St. Cloud is 106 feet lower than Foley

Planning for Growth

- Orderly
 Annexation Area Gilmanton
 Township
 - 840 acres of potential growth area
 - Joint Planning
 Board established
 between City &
 Township

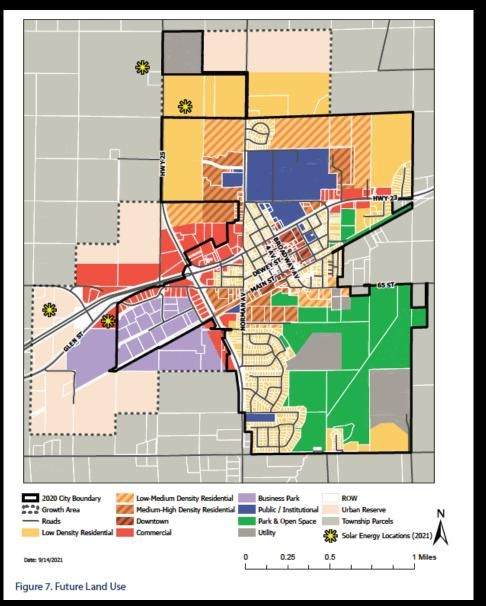


New Industrial Park



Planning for Growth

- Land Use Plan
 - Provides
 guidance for land
 use decisions in
 the City of Foley.
 - AdoptedDecember of2021



Questions?

Sarah A. Brunn

City Administrator

City of Foley

Email: sbrunn@ci.foley.mn.us

Phone: 320-968-7260

